

PARCEL NUMBERS	]
ADJACENT MAPS	·•
MATCH LINE	-

For Assessment Purposes Not to be used for Conveyances

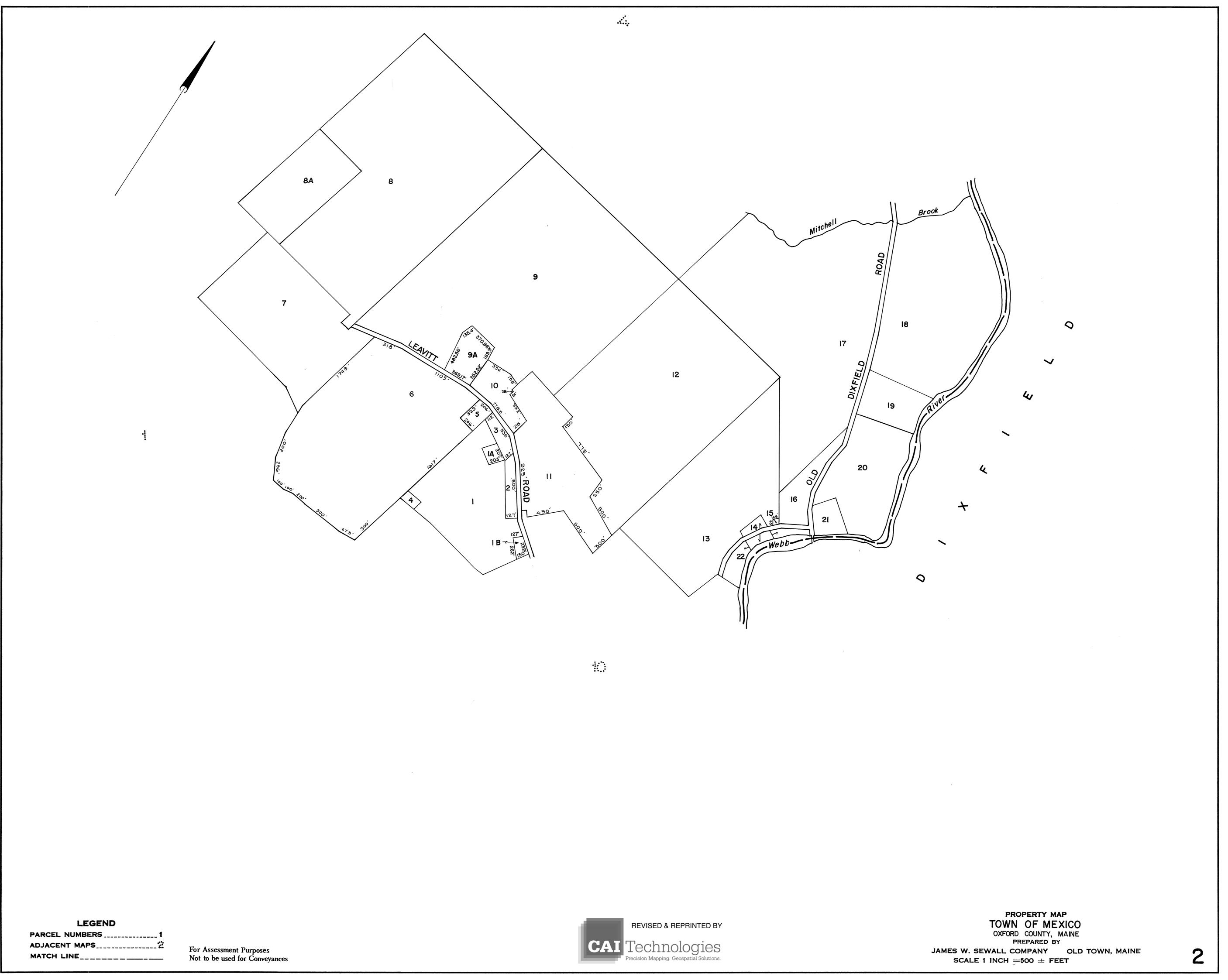


PROPERTY MAP TOWN OF MEXICO OXFORD COUNTY, MAINE PREPARED BY SCALE 1 INCH = 500  $\pm$  FEET

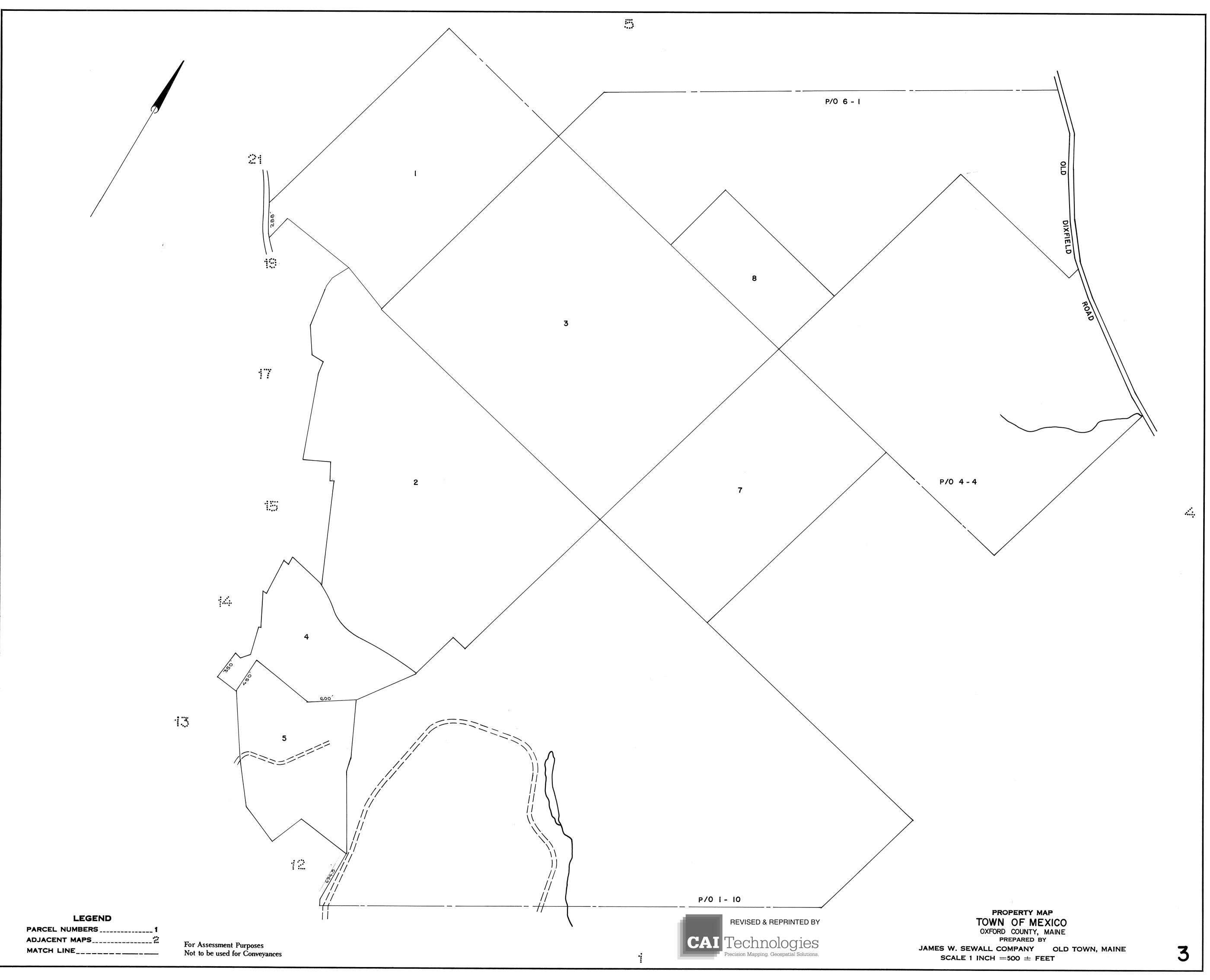
••••

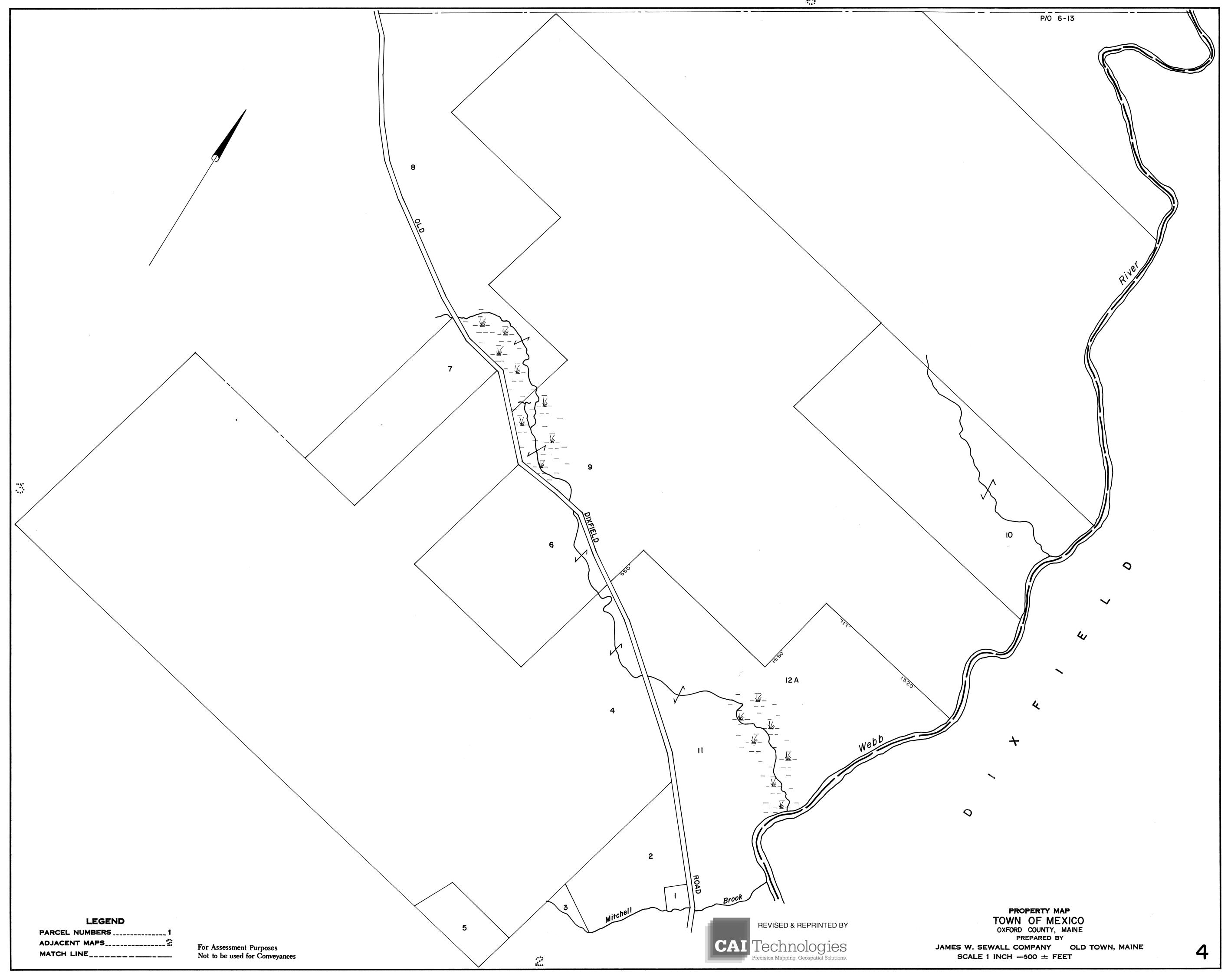


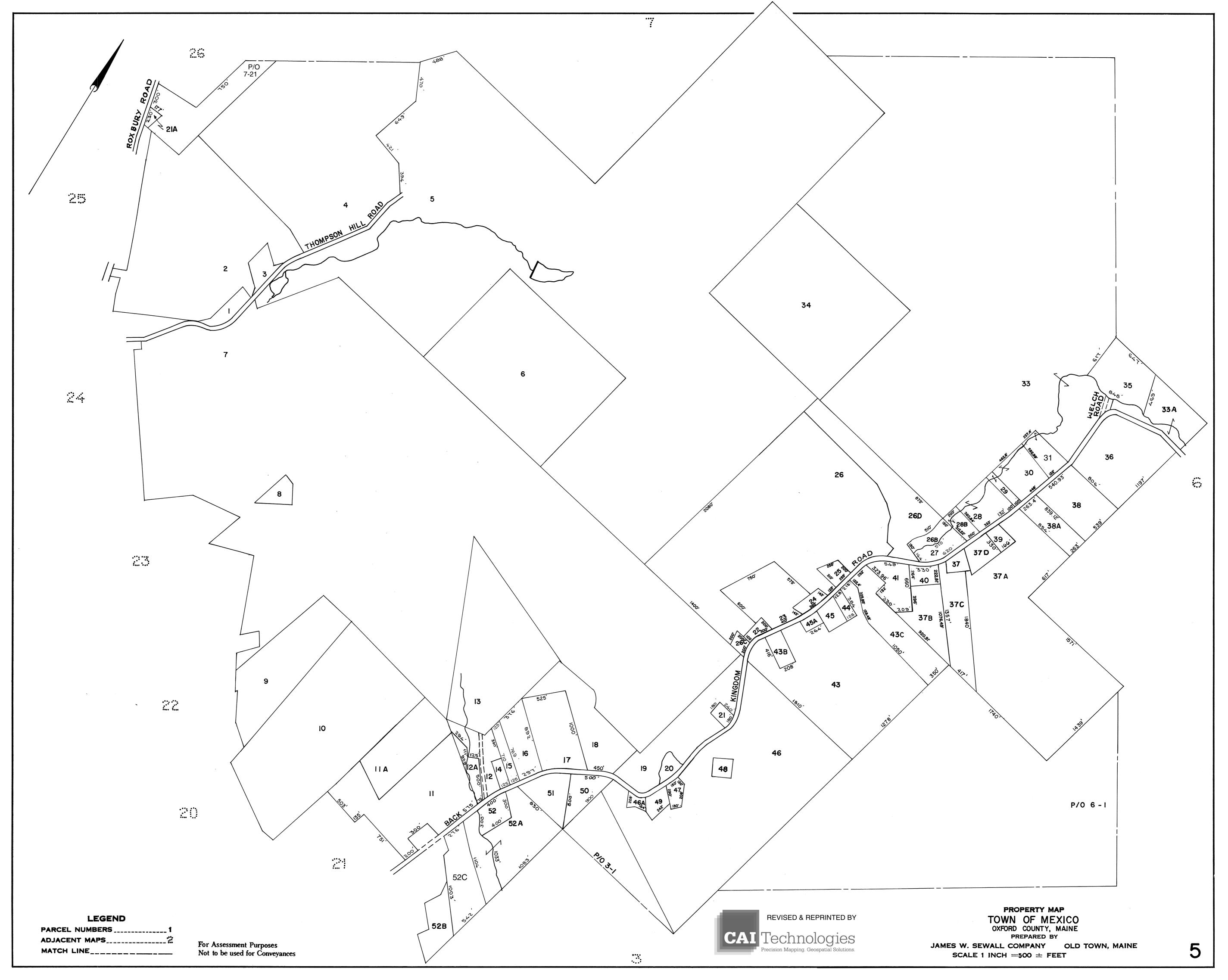
· · · ·

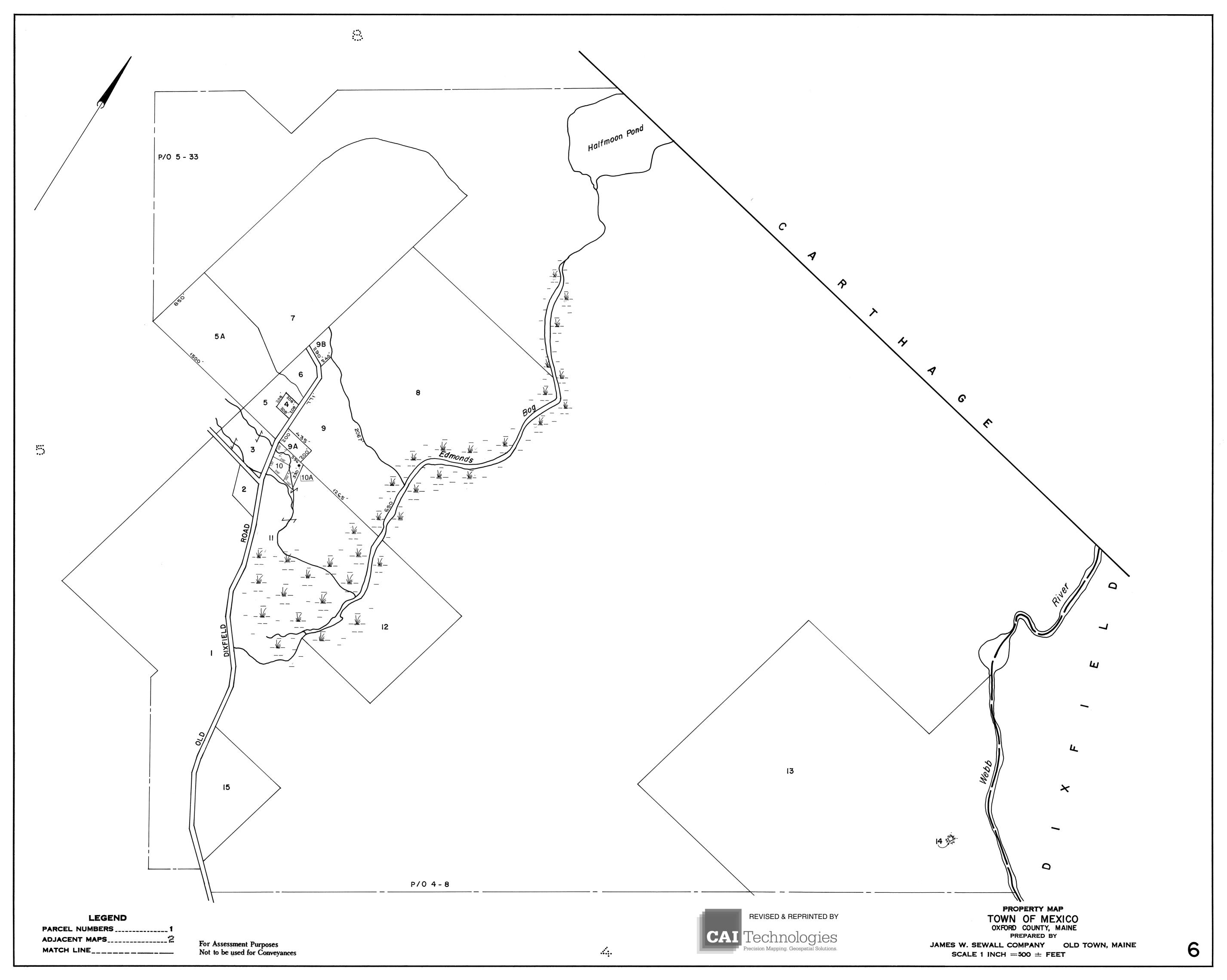


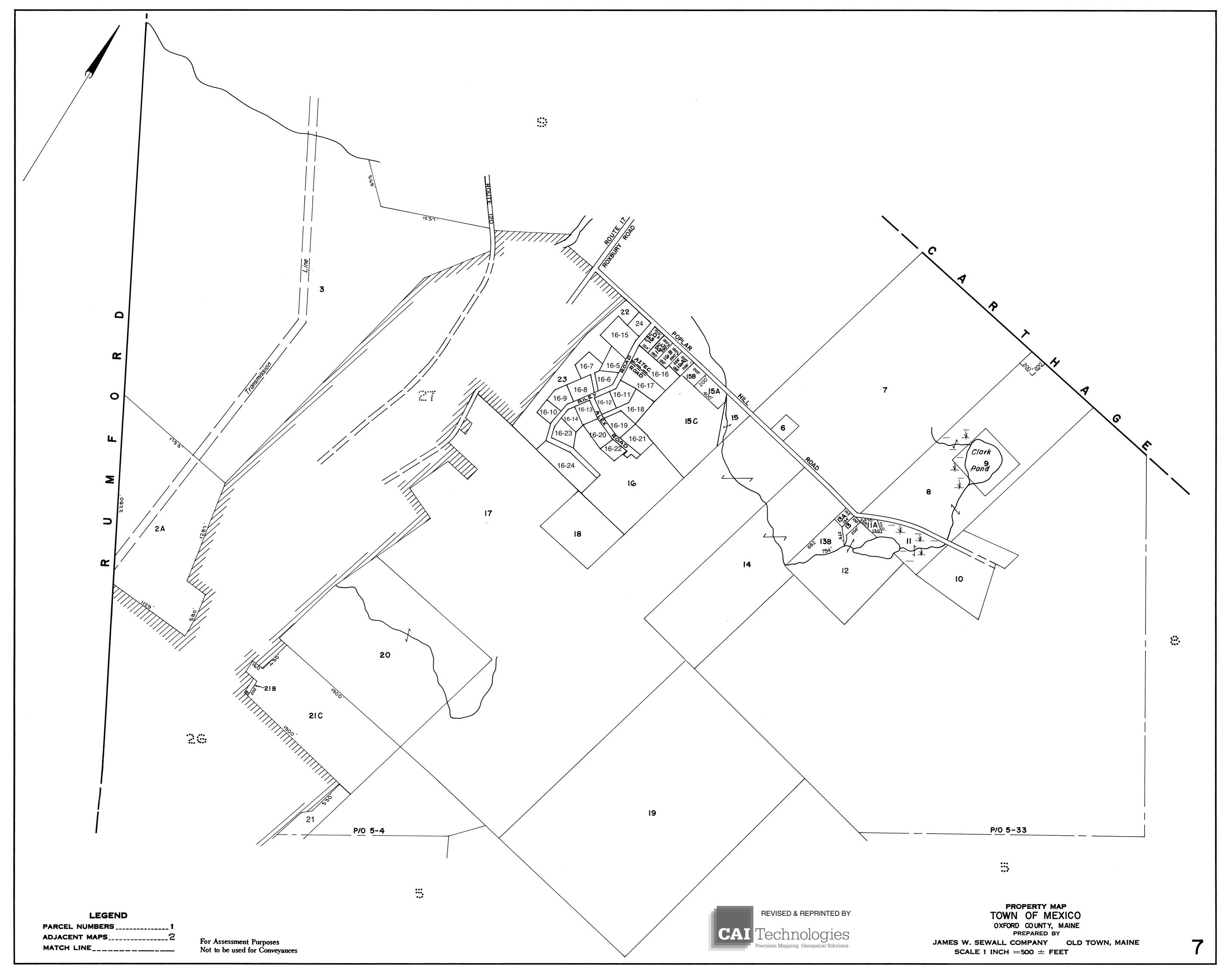


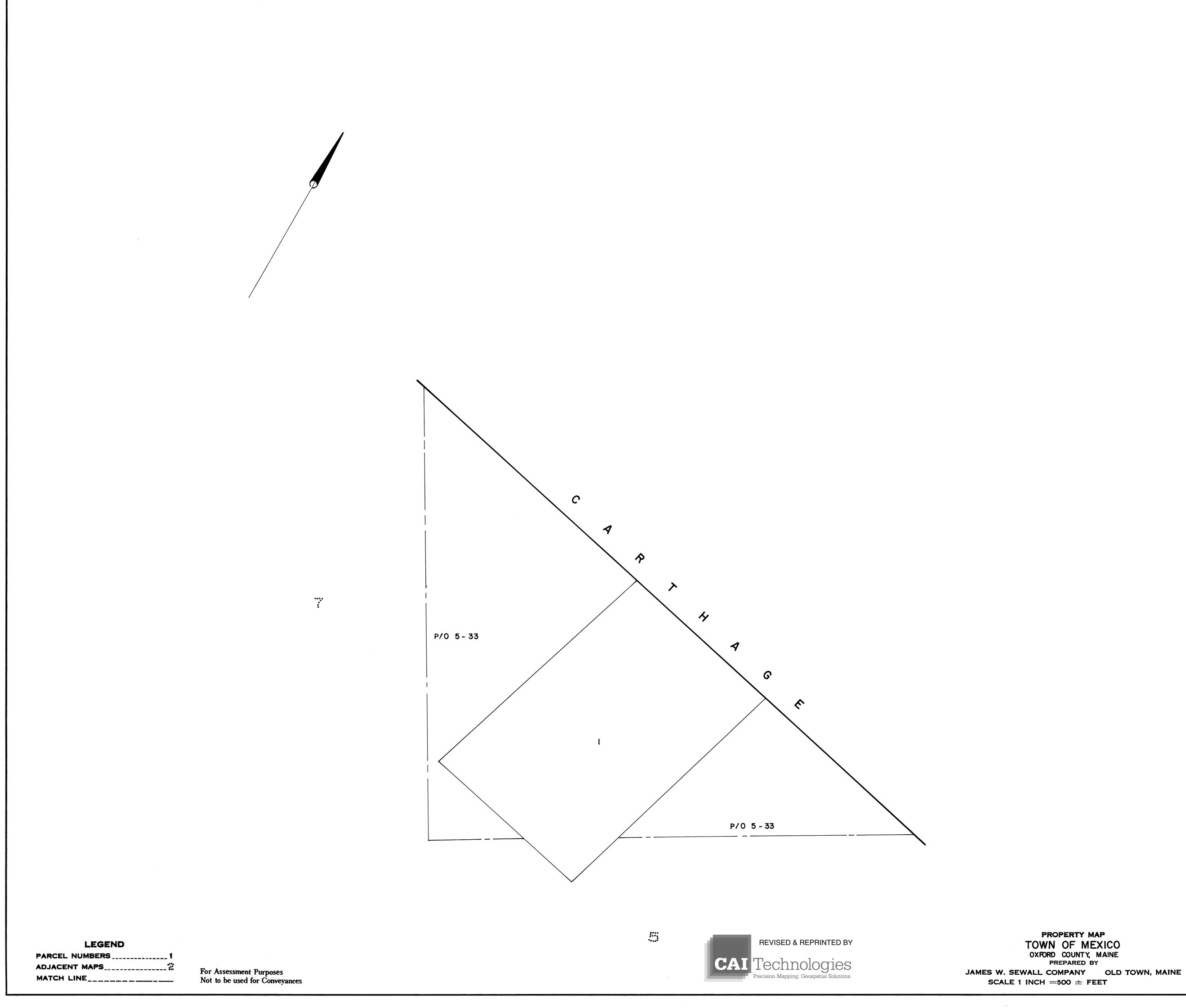




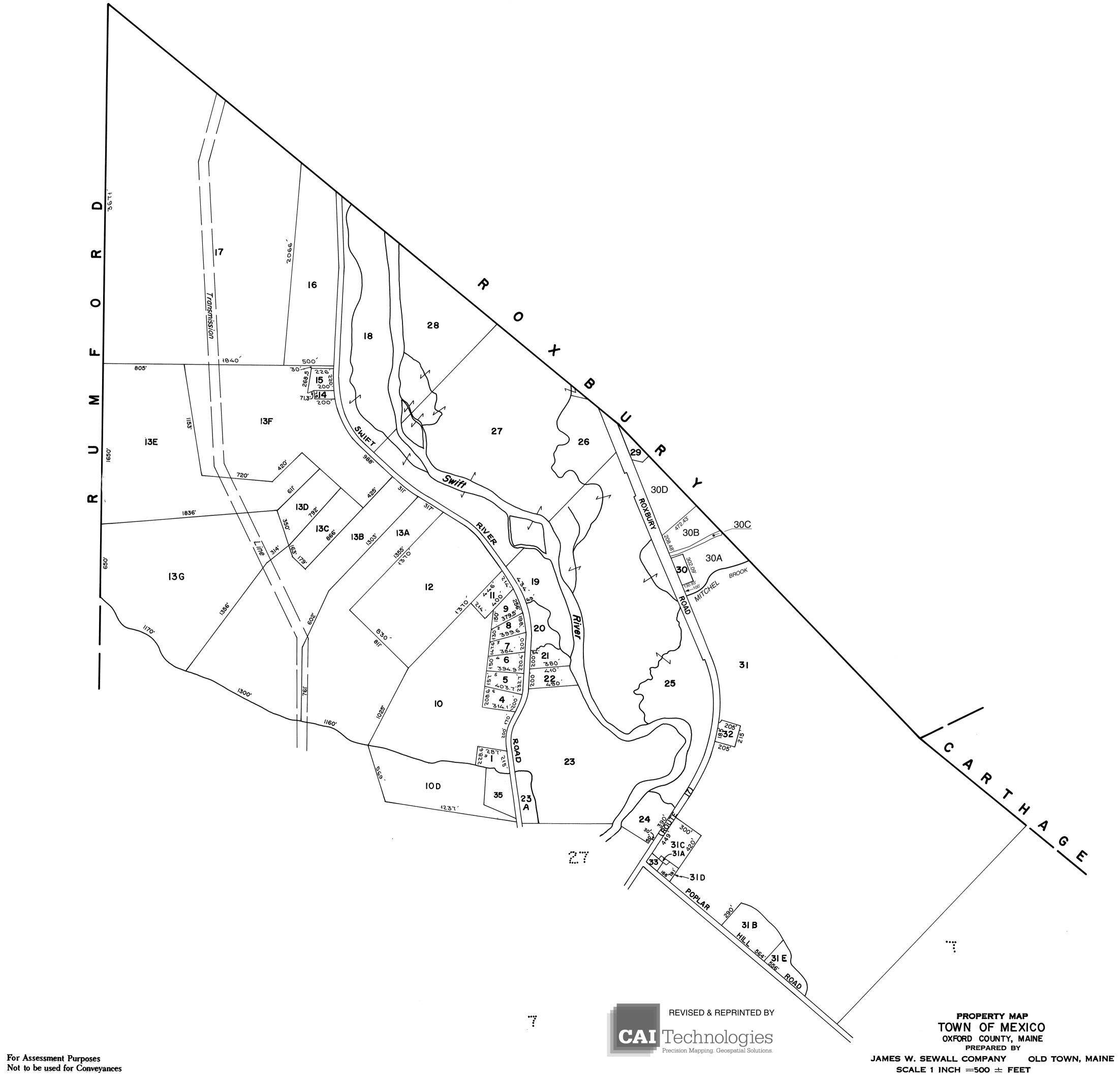






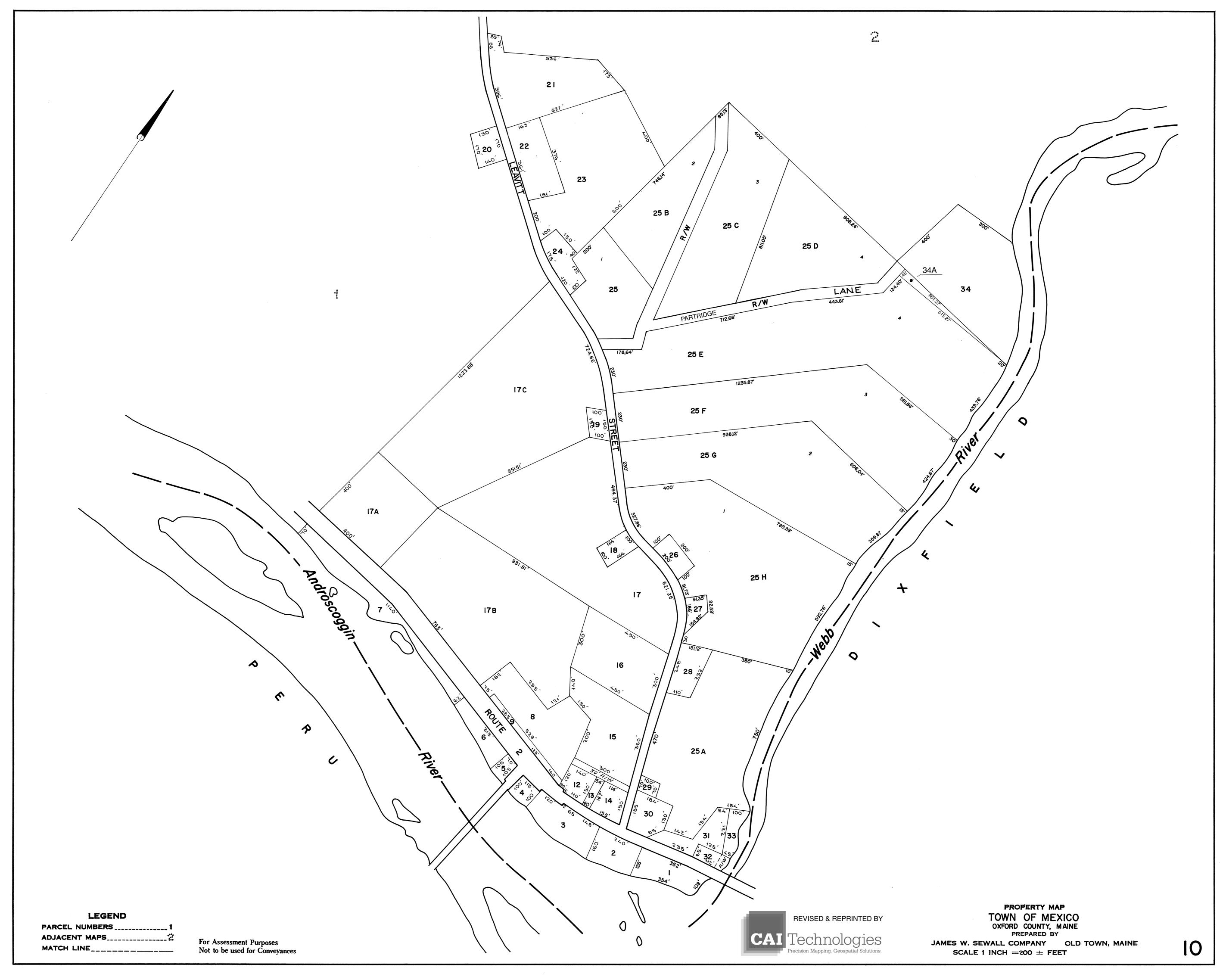






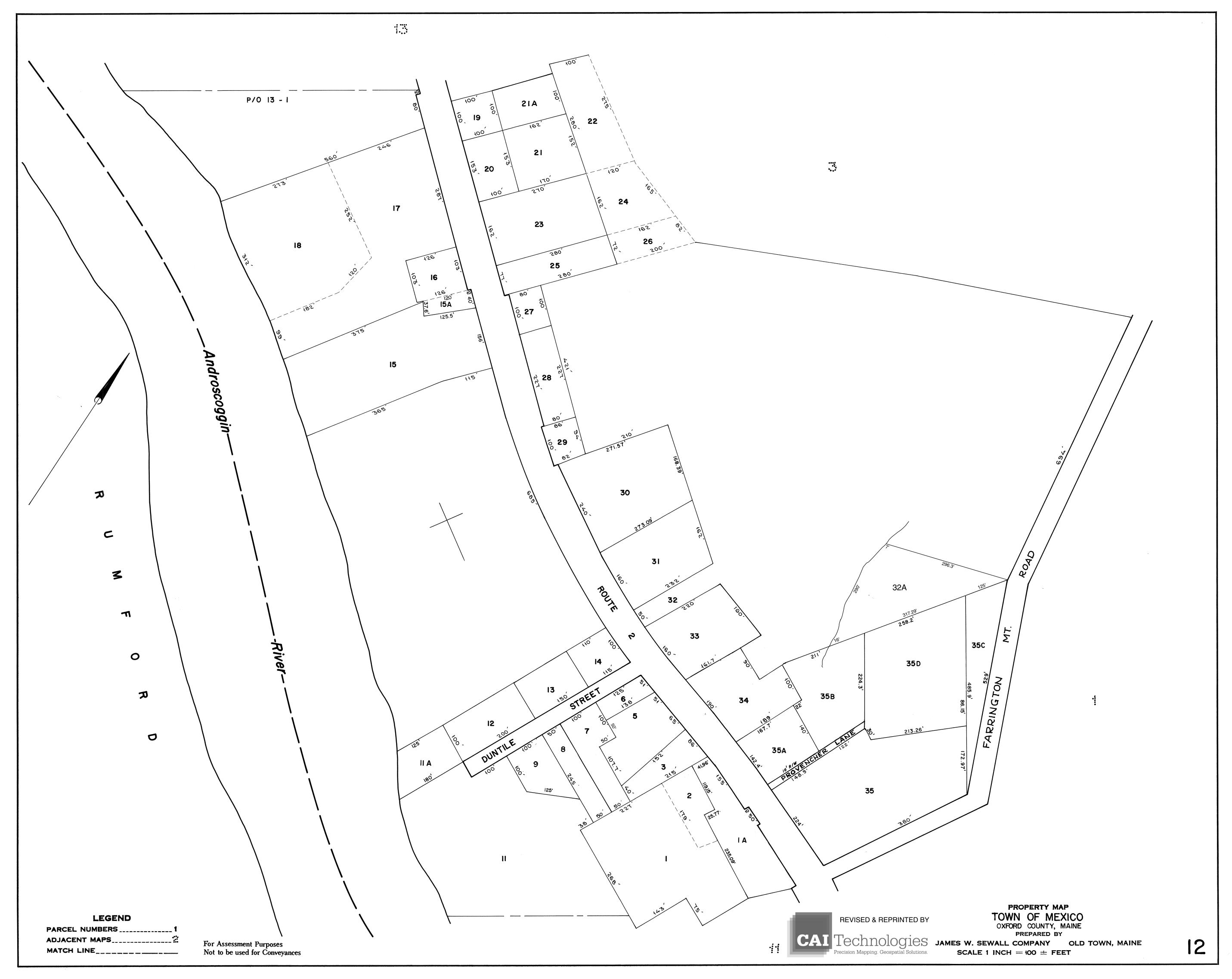
LEGEND	
PARCEL NUMBERS	1
ADJACENT MAPS	•••• •••
MATCH LINE	

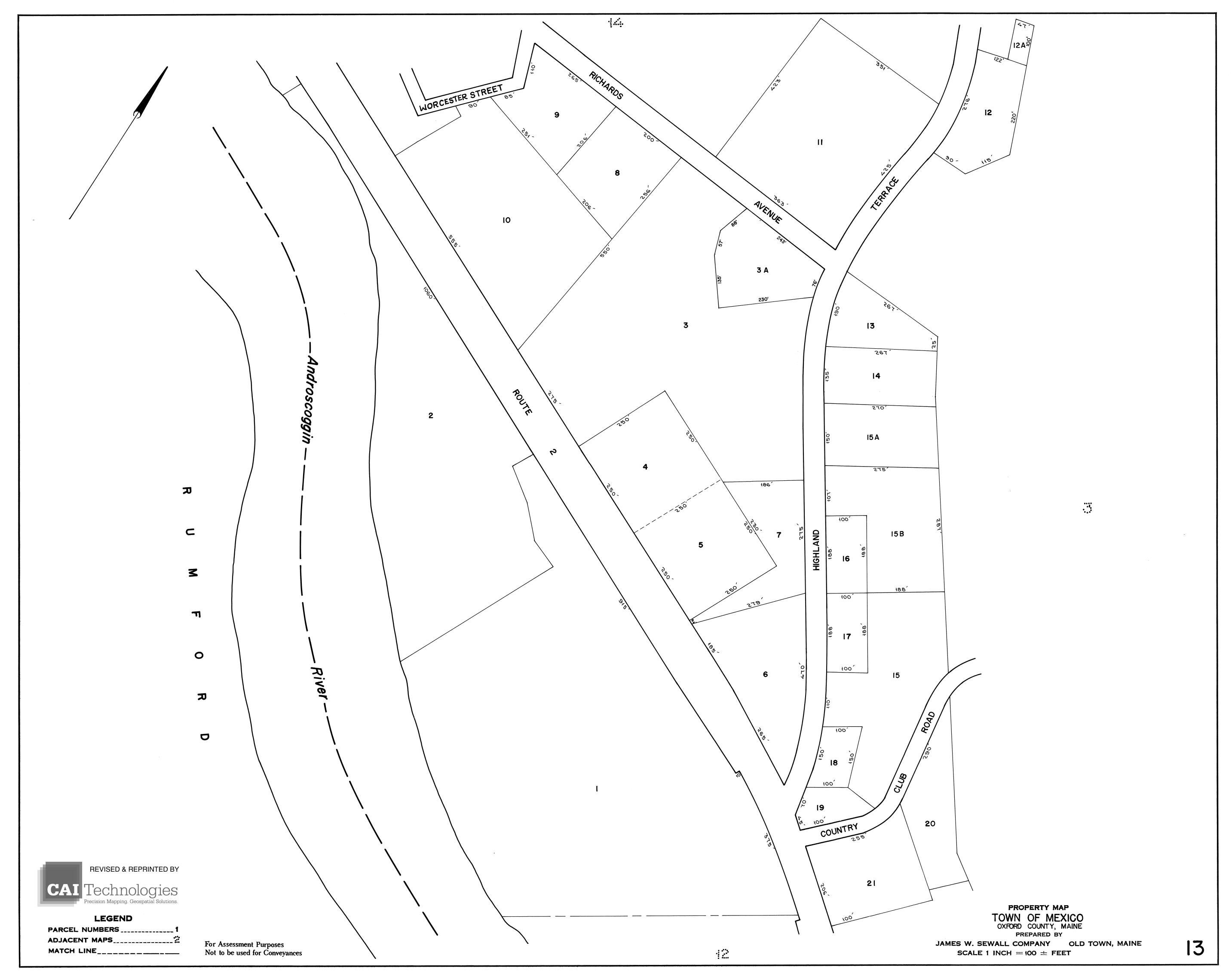


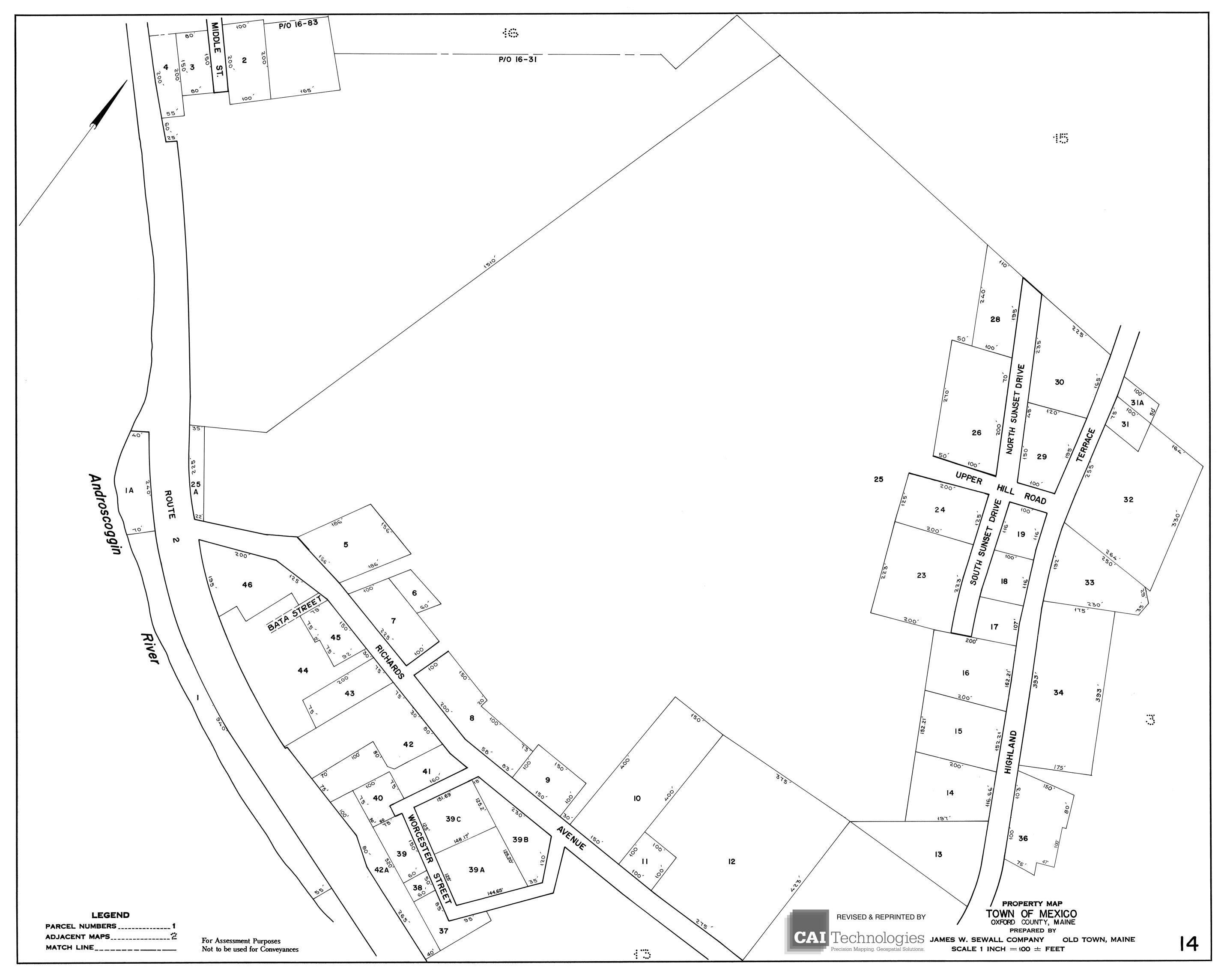


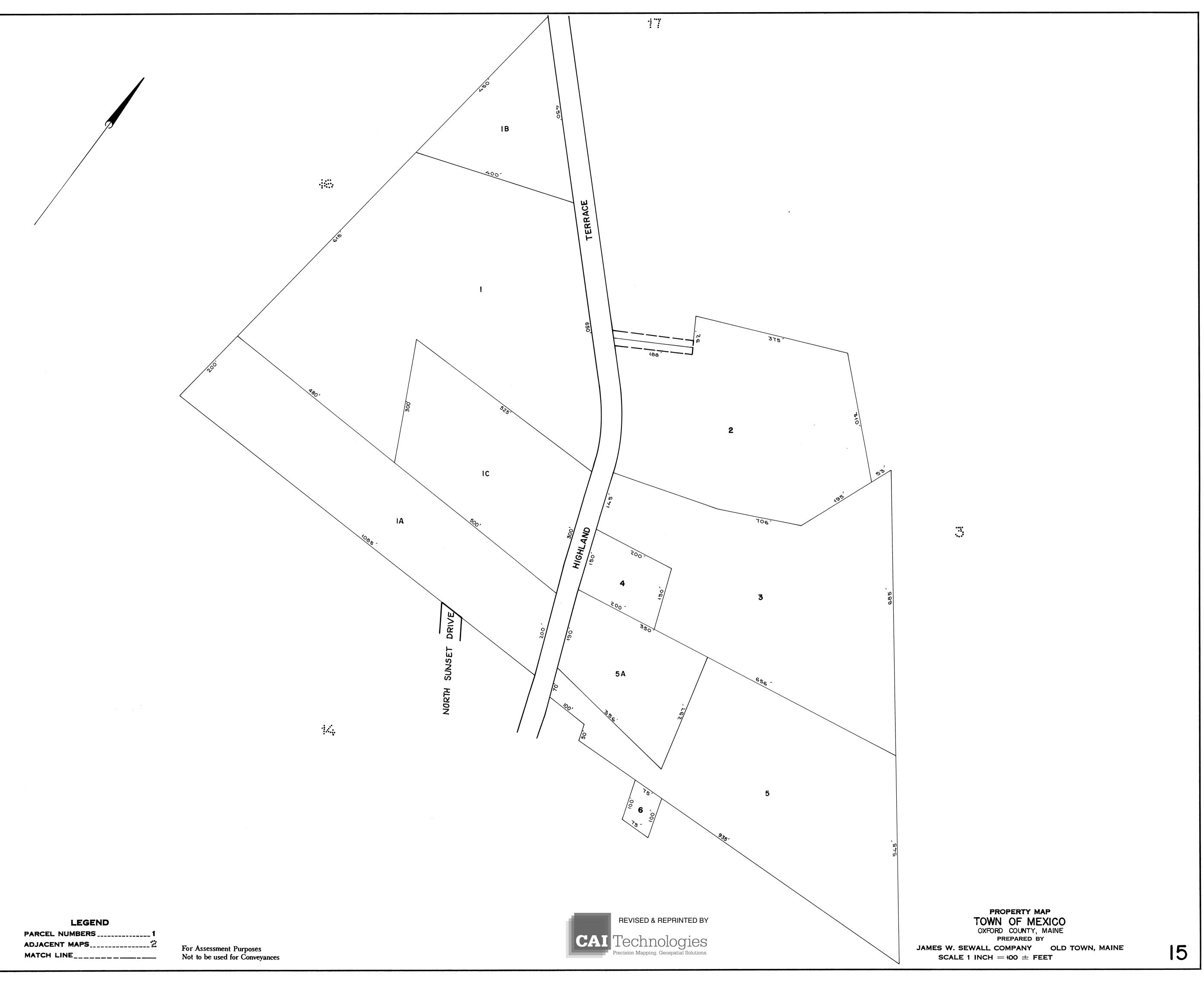




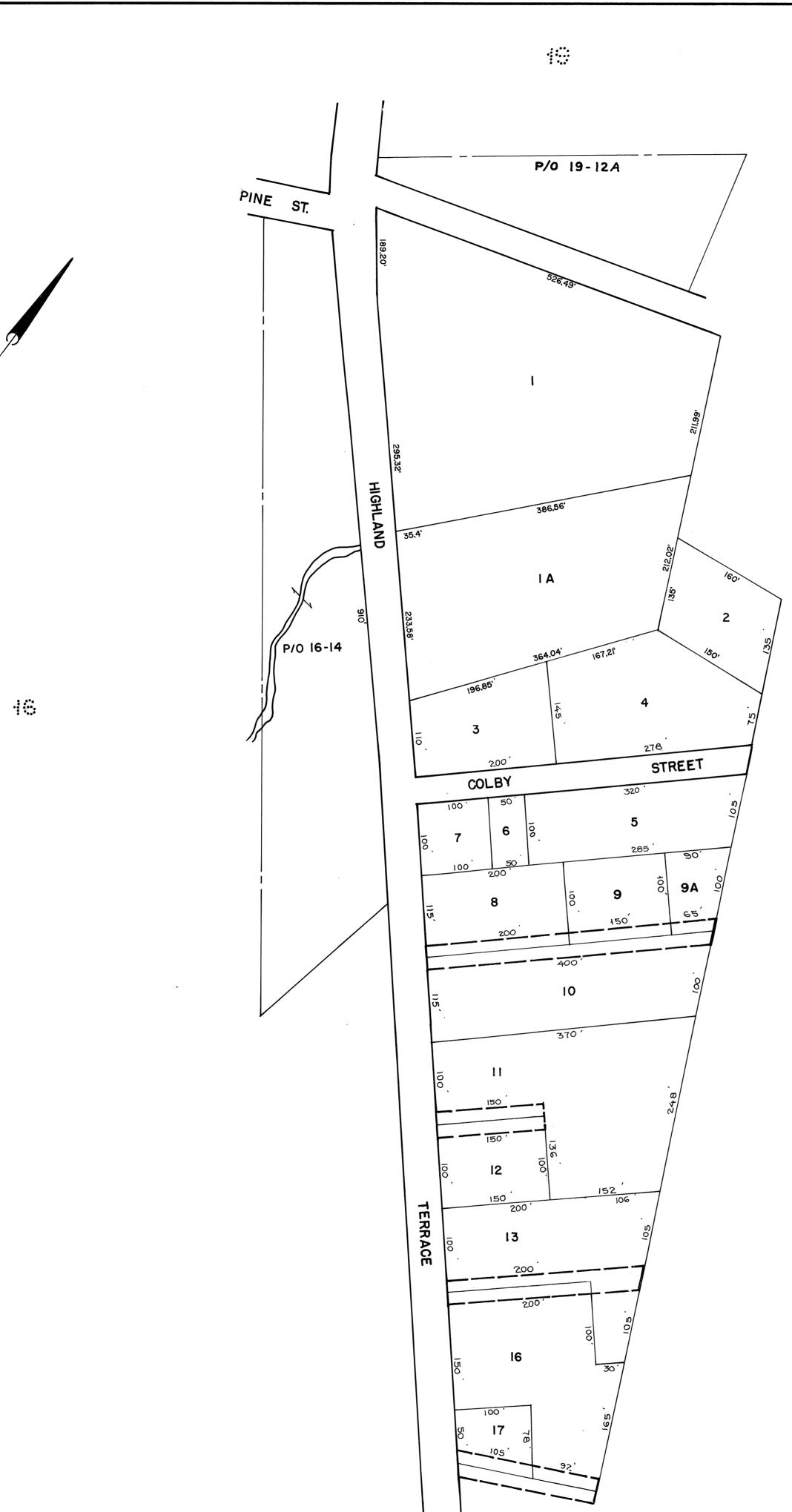












LEGEND

PARCEL NUMBERS \_\_\_\_\_1 ADJACENT MAPS MATCH LINE\_\_\_\_\_

For Assessment Purposes Not to be used for Conveyances

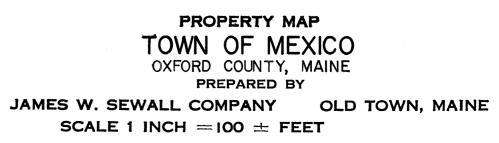
•••••



REVISED & REPRINTED BY

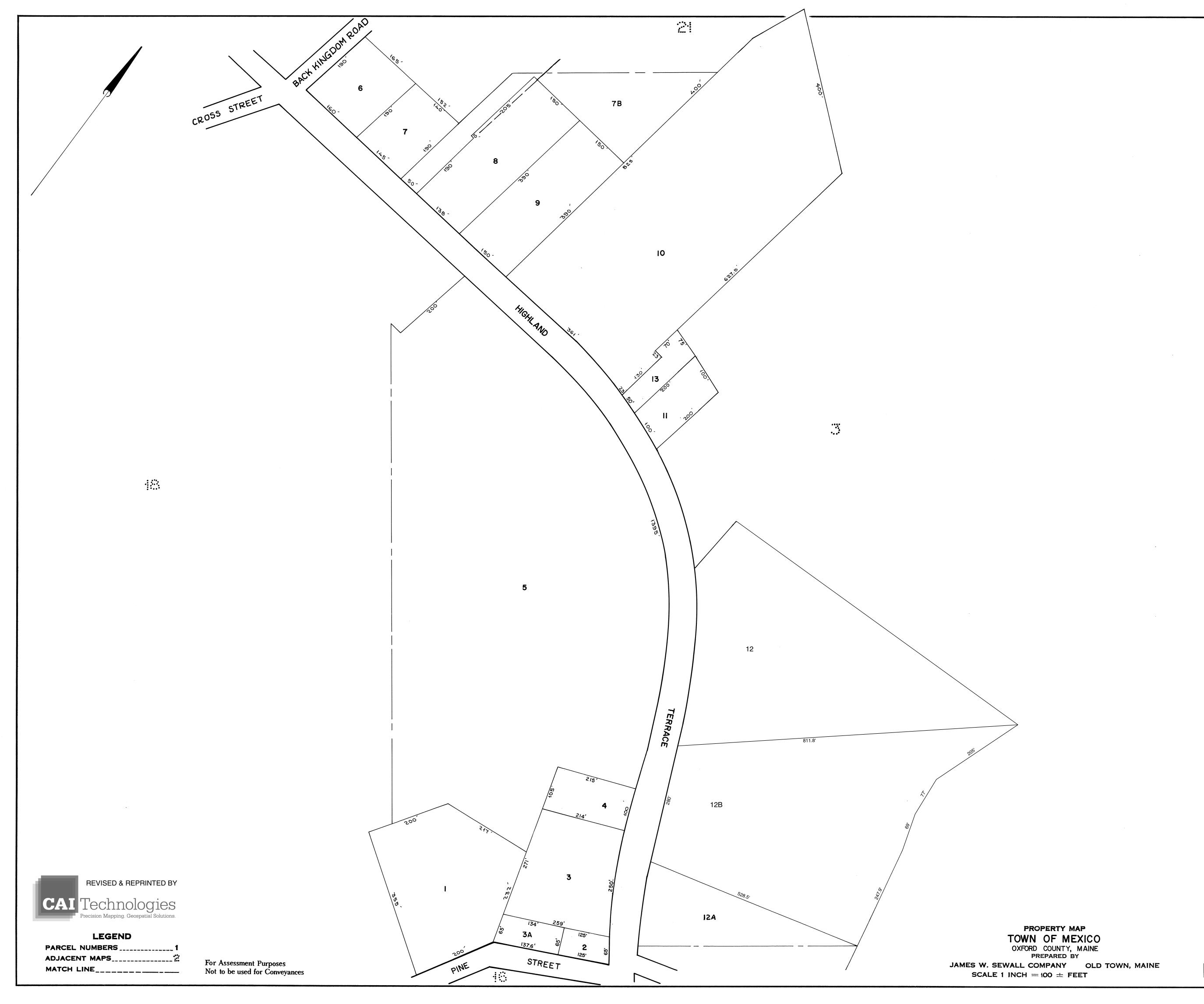
CAI Technologies Precision Mapping. Geospatial Solutions.

SCALE 1 INCH = 100  $\pm$  FEET

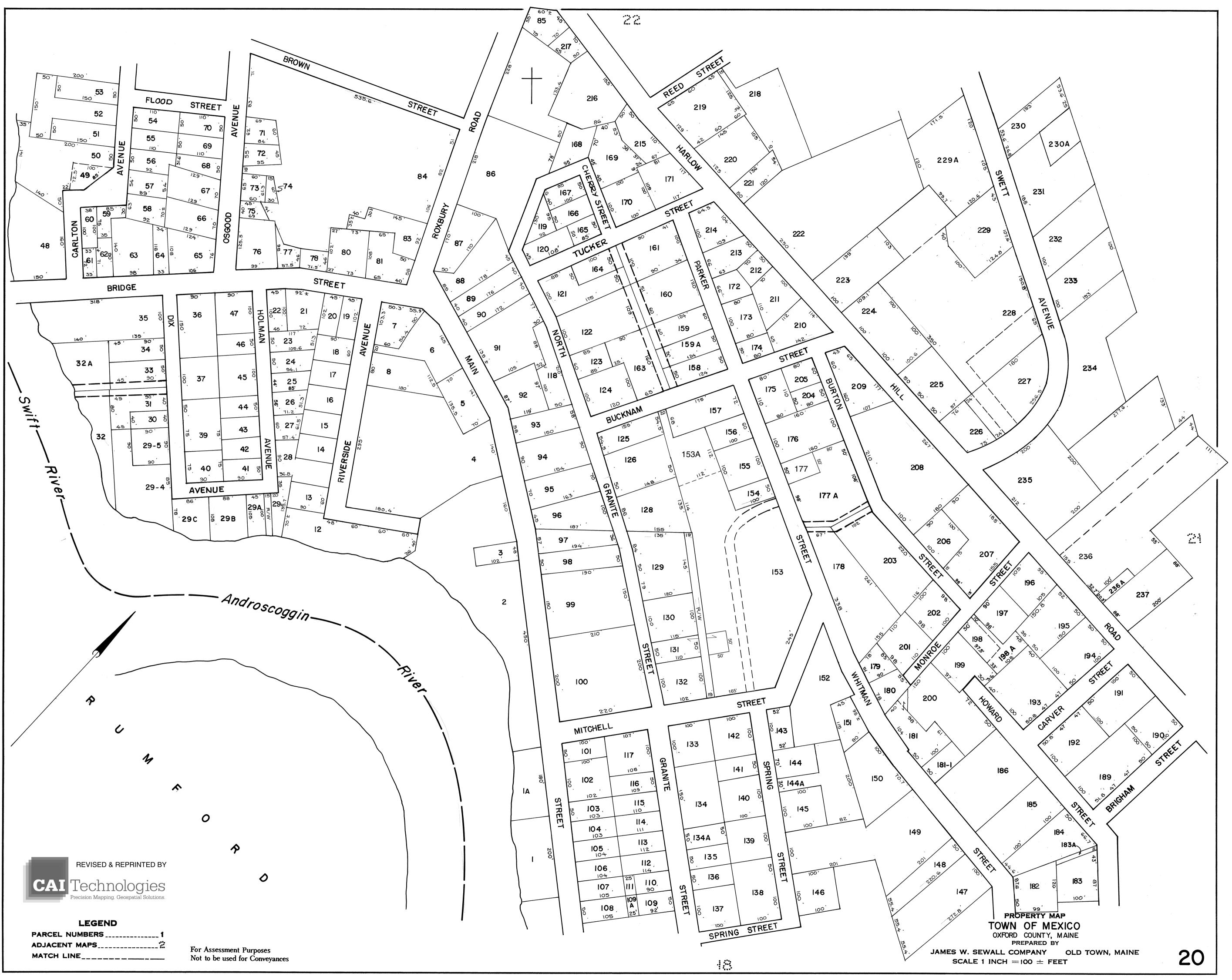


17

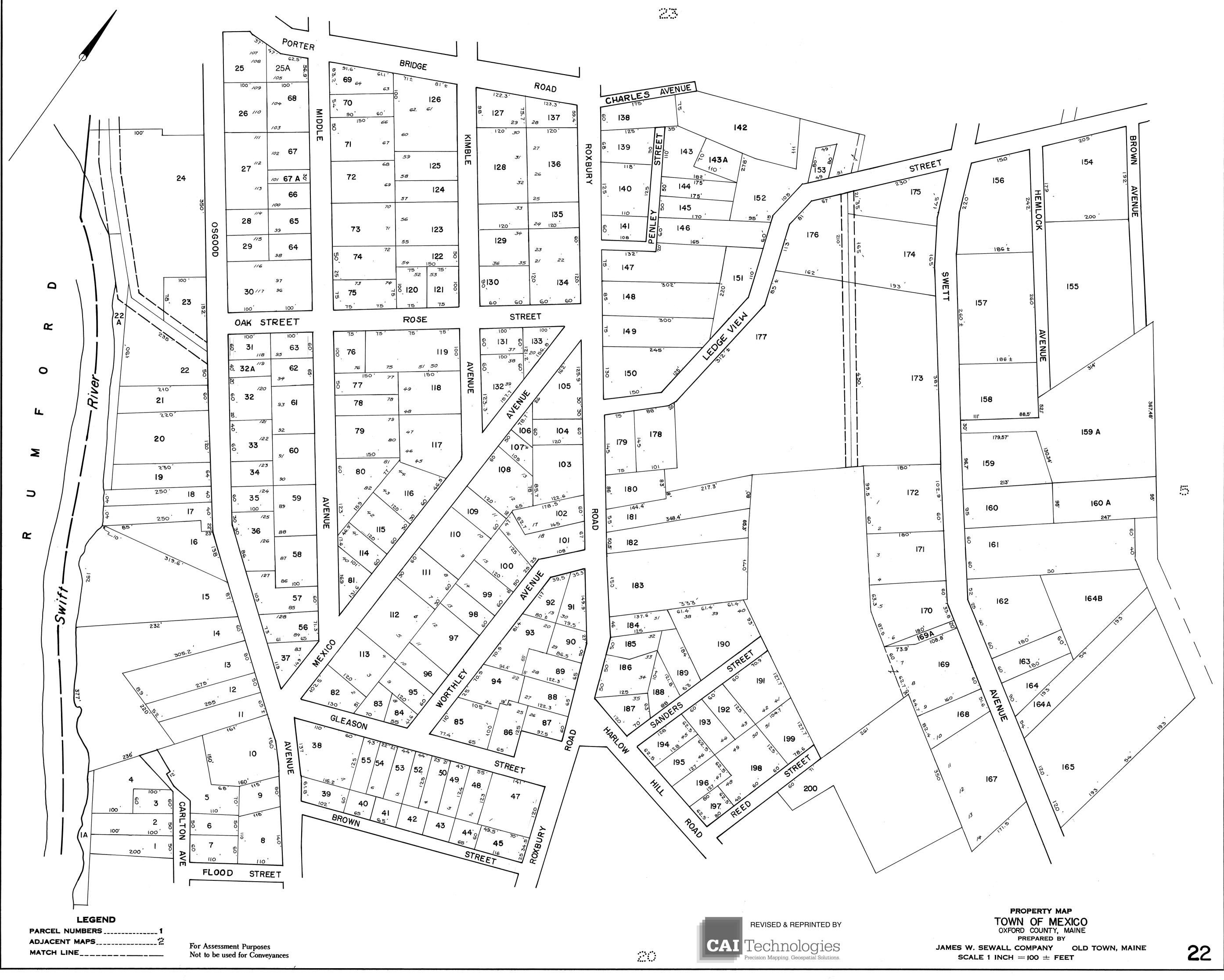
















·4





\*





SCALE 1 INCH = 200  $\pm$  FEET

